Shaw Nature Reserve Trail Run/Walk Routes

=full sun





=shady 🍒 =water 🙀 ≠ =bathrooms



Route: Visitor's Center Loop


Mileage: 1.26 miles







- -Start at Visitor's Center
- -Follow Pinetum Loop Rd
- -Take first right
- -Take immediate left
- -Follow Manor House Lane to Bascom House
- -Turn around at Bascom House back
- -Hop back on Manor House Lane
- -Take first right
- -Follow Pinetum Loop Rd back to Visitor's Center



miles

=shady =full sun Route: 5k loop Mileage: 3.1m (3.2 if in middle of trail) Shaw Natur Start Reserve Visitor Center 🔐 🎏 -Start at Visitor's Center -Follow Pinetum Loop Rd -Take first right onto Trail House loop Rd -Go through pedestrian door at Deer Fence -At bus stop the road turns into Quary Rd -Go through pedestrian door at Deer Fence 3 ті. -Road turns into Pinetum Loop -End at Visitor's Center Quarry Ro **1 Elevation Profile** 747 ft. 664 ft. 581 ft. 497 ft. 1 2 miles

Shaw Nature Reserve Trail Run/Walk Routes

Shaw Nature Reserve Trail Run/Walk Routes

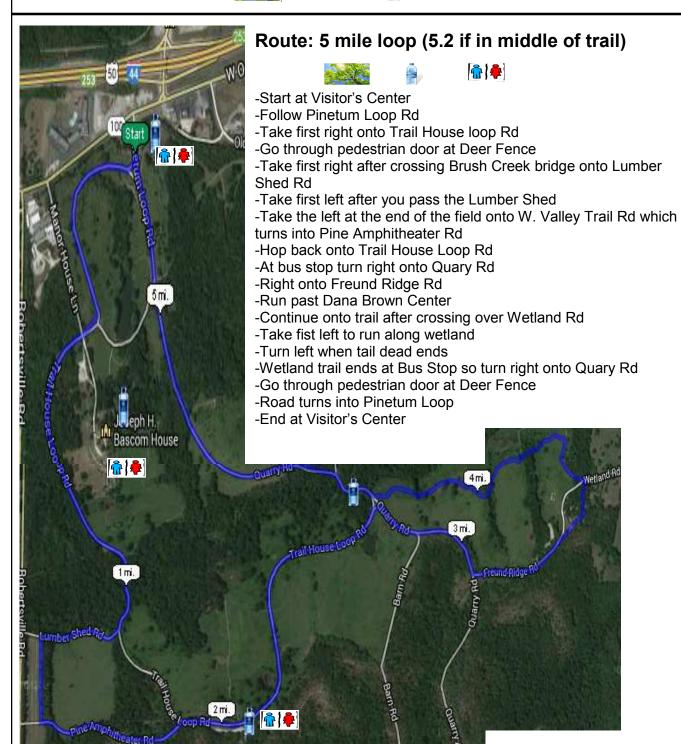




SECURITY = shady









Shaw Nature Reserve Trail Run/Walk Routes



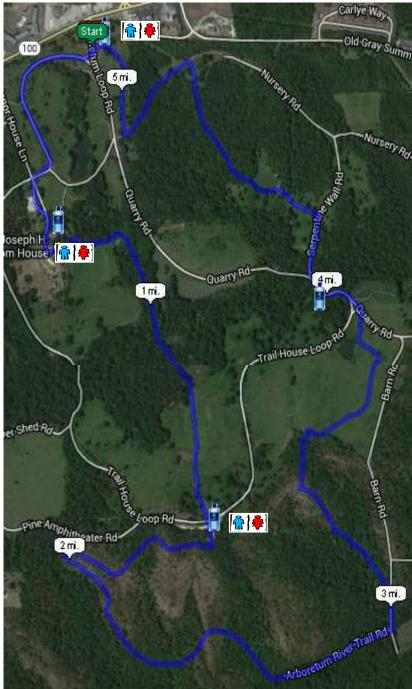


=shady





=water =bathrooms



Route: 5 Mile River Route (5.2 if in middle of trail)







- -Start at Visitor's Center
- -Follow Pinetum Loop Rd
- -Take first right onto Trail House loop
- Go through pedestrian door at Deer Fence
- -Continue on Trail House Loop Rd until you get to the Trail house
- -Right to run down stairs through Trail House
- -Right onto Goddard River Trail
- -Run down past Meramec River
- -Left onto Barn Rd
- -Take fist left to run onto deer trail which will take you past cement blocks and small creek to the Glade
- -Turn right at Glade to go towards **Observation Deck**
- -Turn right at Observation Deck to run on Prairie Trail down hill
- -Turn left at trees and continue downhill
- -Turn left onto Quary Rd
- -Pass Bus Stop, pass over bridge and turn right onto Serpentine Wall Rd
- -Turn left to head towards Wolf Run Lake
- -Turn right after running along lake to hop on Wolf Run Trail
- -Left on Nursery Rd
- -Take first right at end of Wolf Run Trail (should see Pinetum Lake)
- -Run through parking lot towards Visitor's Center
- -End at Visitor's Center

